

Consumer Confidence Water Quality Report 2019

City of Big Bear Lake Department of Water

Big Bear Shores RV Park System

41972 Garstin Drive Big Bear Lake, CA 92315

www.BBLDWP.com

(909) 866-5050

This institution is an equal opportunity provider and employer.





TO OUR CUSTOMERS

The City of Big Bear Lake Department of Water is proud to present our Annual Water Quality Report, also referred to as a Consumer Confidence Report (CCR). By law, each community water system is required to provide this report to its customers each year.

If you don't pay your own water bill because you live in an apartment, condo, or rental property or you get your water from a private ground water well, you may not receive a CCR, but it is still accessible on our website.

Your CCR Provides Need-To-Know Information such as:



Where your water comes from.



A list of **regulated contaminants** detected and the level.



Potential health effects from consuming contaminated water and safeguards against water-related illnesses.




Contaminant levels in your area compared to national standards and any violations of healthbased standards.

Water System Information

This report is a summary of the quality of water provided to our customers. Throughout the year we conduct hundreds of tests for multiple types of water contaminants. In order to ensure that tap water is safe to drink, the U.S. Environmental Protection Agency (USEPA) and the State Water Resources Control Board prescribe regulations that limit the amount of certain contaminants in water provided by public water systems. Department regulations also establish limits for contaminants in bottled water that provide similar protection for public health.


DWP's Sources

The City of Big Bear Lake Department of Water produces all its water from local ground water sources. There are 2 wells, 3 boosters and 1 reservoir with a total storage capacity of 125,000 gallons in the Big Bear Shores RV Park system. We also have 4 portable generators, and 2 portable booster pumps. In 2019 there were 5.35 million gallons of water produced out of the Big Bear Shores RV Park system.



Drinking Water Sources

Sources of drinking water (both tap water and bottled water) can include rivers, lakes, streams, ponds, reservoirs, springs, and wells. As water travels over the surface of the land or through the ground, it dissolves naturally occurring minerals and, in some cases, radioactive material, and can pick up substances resulting from the presence of animals or from human activity. As a result, all drinking water, including bottled water, may reasonably be expected to contain at least small amounts of some contaminants. The presence of contaminants does not necessarily indicate that the water poses a health risk. More information about contaminants and potential health effects can be obtained by calling the USEPA's Safe Drinking Water Hotline at (800) 426-4791.



We test the drinking water quality for many constituents as required by state and federal regulations. This report shows the results of our monitoring for the period of January 1 - December 31, 2019.

Este informe contiene informacion muy importante sobre su agua potable. Traduzcalo o hable con alguien que lo entienda bien.


Use Only What You Need

The BBLDWP is a champion for water use efficiency. We give away WaterSense certified sink faucet aerators and showerheads and offer toilet rebates (pre-inspection of the old toilet is required). For years we have offered turf rebates and this year we are increasing the rebate amount while transitioning to additional outdoor efficiency promotions including smart weather based irrigation controllers, efficient sprinkler heads, native plants and more. Last year we started a rain barrel program and we will soon offer a workshop on how to create a "Laundry-to-Landscape" gray water system. To learn more, email Conservation@BBLDWP.com.

Our Motto is Service, Quality, Community.

Our Mission is to cost effectively deliver quality water to meet the needs of our current and future customers.

The City of Big Bear Lake Department of Water is located at 41972 Garstin Drive Big Bear Lake, CA 92315 and is open Monday through Friday from 8:00 a.m. until 4:30 p.m. Our Board of Directors meets on the fourth Tuesday of every month at 9:00 a.m. at our Garstin office. The public is welcome to participate in these meetings. Our phone number is (909) 866-5050.



DEFINITIONS

The following terms and abbreviations are used in tables 1, 2, and 3:

- Action Level (AL): The concentration of a contaminant, which, if exceeded, triggers treatment or other requirements that a water system must follow.
- Contaminant: Any physical, chemical, biological or radiological substance or matter in water. Drinking
 water may reasonably be expected to contain at least small amounts of some contaminants. Some
 contaminants may be harmful if consumed at certain levels in drinking water. The presence of
 contaminants does not necessarily indicate that the water poses a health risk.
- Maximum Contaminant Level (MCL): The highest level of a contaminant that is allowed in drinking water. Primary MCLs are set as close to the PHGs (or MCLGs) as is economically and technologically feasible. Secondary MCLs are set to protect the odor, taste, and appearance of drinking water.
- o **Maximum Contaminant Level Goal (MCLG):** The level of a contaminant in drinking water, below which, there is no known or expected risk to health. MCLGs are set by the USEPA.
- N/A: Not applicable
- N/S: No standard
- ND: Not detectable at testing limit.
- o Nephelometric Turbidity Units (NTU): This is a measure of suspended material in water.
- o ppm: parts of substance per million parts of water or milligrams per liter
- ppb: parts of substance per billion parts of water or micrograms per liter
- pCi/L: picocuries per liter (a measure of radiation)
- o **Public Health Goal (PHG):** The level of a contaminant in drinking water, below which, there is no known or expected risk to health. PHG's are set by the California Environmental Protection Agency.

Contaminants

Contaminants that may be present in source water before we treat it include:

- Microbial contaminants, such as viruses and bacteria, may come from sewage treatment plants, septic systems, agricultural livestock operations, and wildlife.
- Inorganic contaminants, such as salts and metals, can be naturally occurring or result from urban storm water runoff, industrial or domestic wastewater discharges, oil and gas production, mining, or farming.
- Pesticides and herbicides may come from a variety of sources such as agriculture, urban storm water runoff, and residential uses.
- Organic chemical contaminants, including synthetic and volatile organic chemicals, are byproducts of industrial processes and petroleum production, and can also come from gas stations, urban storm water runoff, agricultural application, and septic systems.
- Radioactive contaminants can be naturally occurring or be the result of oil and gas production and mining activities.



How To Read The Tables

- Starting with a Substance, read across.
- Last sample is the year the sample was taken.
- Range tells the highest and lowest amounts measured.
- o Goal, MCLG or PHG is the goal level for that substance (this may be lower than what is allowed).
- o State MCL shows the highest level of substance (contaminant) allowed.
- Average Detected represents the measured amount (less is better).
- o A No under Violation indicates government requirements were met.
- Major Sources in Drinking Water tells where the substance usually originates.

Water Information Sources

- o American Water Works Association: www.awwa.org
- Centers for Disease Control and Prevention: www.cdc.gov
- City of Big Bear Lake Department of Water: www.bbldwp.com
- National Library of Medicine/National Institute of Health: www.nlm.nih.gov/medlineplus/drinkingwater.html
- State Water Resources Control Board, Division of Drinking Water: www.waterboards.ca.gov/drinking_water/programs/
- o United States Environmental Protection Agency (USEPA): www.epa.gov

Some people may become more vulnerable to contaminants in drinking water than the general population. Immuno-compromised persons such as persons with cancer undergoing chemotherapy, persons who have undergone organ transplants, people with HIV/AIDS or other immune system disorders, some elderly, and infants can be particularly at risk from infections.

These people should seek advice about drinking water from their health care providers. USEPA/Centers for Disease Control (CDC) guidelines on appropriate means to lessen the risk of infection by Cryptosporidium and other microbial contaminants are available from the Safe Drinking Water Hotline (800) 426-4791.

WATER QUALITY DATA FOR 2019

The following tables list all the drinking water contaminants detected during the most recent sampling. The presence of contaminants in the water does not necessarily indicate that the water poses a health risk. The state requires us to monitor for certain contaminants less than once per year because the concentrations of these contaminants do not change frequently. Some data, though representative of the water quality, is more than one year old.

Table 1: Primary Regulated Contaminants

Regulated Contaminants	Last Sample	Range Detected		Goal (PHG or	State	Average	Violation	Major Sources			
		Low	High	MCLG)	MCL	Detected					
Microbiological (sampled monthly)											
Total Coliform Bacteria (# positive)	2019	0	0	0	2/ month	0	No	Naturally present in the environment			
Clarity (Next sample in 2020)											
Turbidity (NTU)	2014	0.2	1.3	N/A	5	0.75	No	Soil runoff			
Inorganic Chemicals (Next sample 2020)											
*Arsenic (ppb)	2014	ND	32	4	10	16	*See note	Erosion of natural deposits			
Fluoride (ppm)	2014	0.13	1.1	1	2	0.6	No	Erosion of natural deposits			
Nitrate (as NO3-N) (ppm)	2019	ND	0.63	10	10	0.31	No	Erosion of natural deposits			
Radioactivity (sam	pled every	9 yea	rs)								
Gross Alpha Activity (pCi/L)	2011	ND	ND	0	15	0	No	Erosion of natural deposits			
Uranium (pCi/L)	2011	ND	ND	0.43	20	0	No	Erosion of natural deposits			
Additional Constitu	Additional Constituents (Next sample in 2020)										
PH (units)	2014	7.8	8.8	N/S	N/S	8.3	No	N/A			
Hardness (CaCO3) (ppm)	2014	14	230	N/S	N/S	122	No	N/A			
Calcium (ppm)	2014	2.5	42	N/S	N/S	22.2	No	N/A			
Magnesium (ppm)	2014	1.9	31	N/S	N/S	16.5	No	N/A			
Sodium (ppm)	2014	10	82	N/S	N/S	46	No	N/A			
Potassium (ppm)	2014	1.3	1.6	N/S	N/S	1.4	No	N/A			
Bicarbonate (ppm)	2014	190	300	N/S	N/S	245	No	N/A			
Carbonate	2014	1.4	14	N/S	N/S	8.2	No	N/A			
Total Alkalinity (ppm)	2014	180	240	N/S	N/S	210	No	N/A			

^{*}Arsenic: Some people who drink water containing arsenic in excess of the MCL over many years may experience skin damage or circulatory system problems, and may have an increased risk of getting cancer.

Big Bear Shores RV Park is a Transient Non-Community Water System (TNCWS), a public water system that provides water in a place where people do not remain for long periods of time (such as a gas station or campground). As such, many of the standards are not applicable because guests are not expected to consume enough contaminants to have an effect on their health.

Table 2: Secondary Standards

Regulated Contaminants	Last Sample	Range Detected		Goal (PHG or	State MCL	Average Detected	Violation	Major Sources		
		Low	High	MCLG)	WICL	Detected				
Secondary Standards (Next sample in 2020)										
Odor-Threshold (units)	2014	1	1	N/S	3	1	No	Naturally-occurring organic materials		
Chloride (ppm)	2014	2.5	5.1	N/S	500	3.8	No	Runoff/leaching from natural deposits		
Sulfate (ppm)	2014	5	13	N/S	500	9	No	Runoff/leaching from natural deposits		
Total Dissolved Solids (ppm)	2014	240	250	N/S	1000	245	No	Runoff/leaching from natural deposits		
Zinc (ppb)	2014	ND	ND	N/S	1000	0	No	Leaching from natural deposits		

Secondary Standards are for contaminants that can affect the taste, odor, or appearance of the drinking water. There are no PHGs, or mandatory standard health effects language for these constituents because secondary MCLs are set on the basis of aesthetics.

Table 3: Unregulated Contaminants

Unregulated Contaminants	Last Sample		nge ected High	Goal (PHG or MCLG)	State MCL	Average Detected	Violation	Major Sources	
Unregulated Inorganic Chemicals (Next sample in 2020)									
Boron (ppb)	2014	ND	150	N/S	1000	75	No	Erosion of natural deposits	
Vanadium (ppb)	2014	ND	16	N/S	50	8	No	Erosion of natural deposits	

The City of Big Bear Lake Department of Water sampled for more than 80 regulated and unregulated chemicals, both organic and inorganic. Unless noted, the other results were non-detectable.

A source water assessment (SWA) summarizes the likelihood of individual drinking water sources becoming contaminated (usually a short-term "contamination event") and serves as a foundation for public water systems to prepare source water (drinking water) protection plans and implement protection measures.

A source water assessment was conducted of the domestic water wells for the City of Big Bear Lake Department of Water Big Bear Shores RV Park system in December 2001. A copy of the complete assessment may be viewed at the Water Department's office at 41972 Garstin Drive in Big Bear Lake or at the SWRCB San Bernardino District office, 464 West 4th Street, Suite 437, San Bernardino, CA 92401. You may also request a summary of the assessment be sent to you by contacting Jason Hall, Production Supervisor, City of Big Bear Lake Department of Water, P.O. Box 1929, Big Bear Lake, CA 92315, or call (909) 866-5050.



